



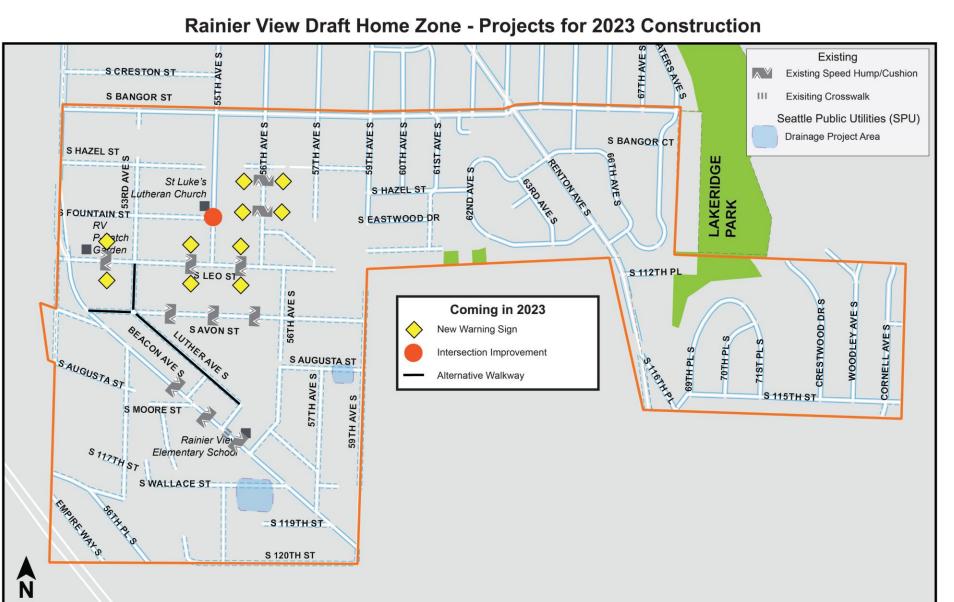
Meeting Agenda

- 1. Introduction/Buffer Time 5 min
- 2. Updates 30 min
 - 1. Review Progress to Date
 - 2. Projects Coming in 2023
 - 3. Ongoing Development
 - 4. Walkways Metro Coordination
- 3. Creating Home Zone Funded Projects 25 min
 - 1. Additional Outreach
 - 2. Questions for Steering Committee



Projects Coming in 2023

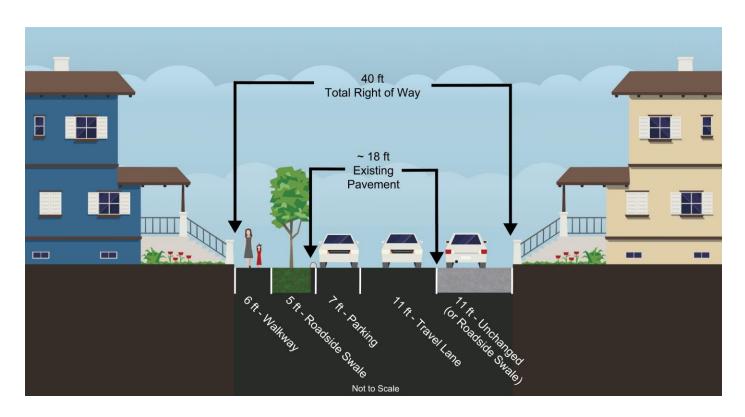
- Alternative Walkways:
 - Luther Ave S
 - S Avon St
 - 53rd Ave S
- Signs near existing speed humps
- Painted and post at 55th Ave S and S Fountain St



Alternative Walkways

Outreach to Property Owners

- Ensure property owners understand parking changes
- Determine landscaping preferences
- Determine desire for additional roadside swales
- Determine support rate
 - We would like 60% approval



Review of Progress

Ongoing Development

- Website Updated
- Speed Cushions on S Bangor St and Beacon Ave S
- Intersection of 51st Ave S, Beacon Ave S, and S Leo St
- School Crossings
- Walkway Development and Interagency Coordination
- Dedicated Pedestrian Space on S Avon St (from Luther Ave S to 56th Ave S)
- Speed Cushions or Dedicated Pedestrian Space on S Hazel St

Website Updated

Home Zone Program

Home Zones Under Development North Seattle:





Aurora-Licton Urban Village

Olympic Hills

Home Zones Under Development South Seattle:





NewHolly

Rainier View

 Home Zone Program Website Updated

https://www.seattle.gov/transportation/projects-and-programs/programs/home-zone-program

 Please review and get back to me by March 1st with any desired changes

Ongoing Development

- Bangor and Beacon Speed Cushions
- 51st/Beacon Intersection Improvement
- School Crossings on Beacon
 - Northern crossing: RRFB in 2024
 - Southern crossing: needs additional pedestrian improvements (~\$500K)

Rainier View Draft Home Zone - Projects for Outreach/Evaluation (Excludes Walkways)



Walkway Development and Coordination

Metro Coordination:

Walkways along S
Leo St, 56th Ave S,
and part of S Avon St
affected by Route
107

SPU Coordination:

 Focused on walkway improvements outside of SPU study area

Dedicated Pedestrian Space:

 Pilot on S Avon St from Luther Ave S to 56th Ave S

Rainier View Draft Walkways Existing S CRESTON ST Existing Speed Hump/Cushion S BANGOR ST **Exisiting Crosswalk** Seattle Public Utilities (SPU) Drainage Project Area S BANGOR CT LAKERIDGE PARK St Luke's S HAZEL ST FOUNTAIN ST S EASTWOOD DR P-Patch Garden S 112TH PL SAVONST SAUGUSTA ST S AUGUSTA ST MOORE ST Elementary School **Draft Walkway Plan** S WALLACE ST Locations under still under evaluation for feasibility. Alternative Walkway S 119TH ST **Dedicated Pedestrian Space** S 120TH ST Coordinating with SPU Coordinating with King County Metro

Prioritizing Home Zone Dollars

Creating Home Zone Funded Projects

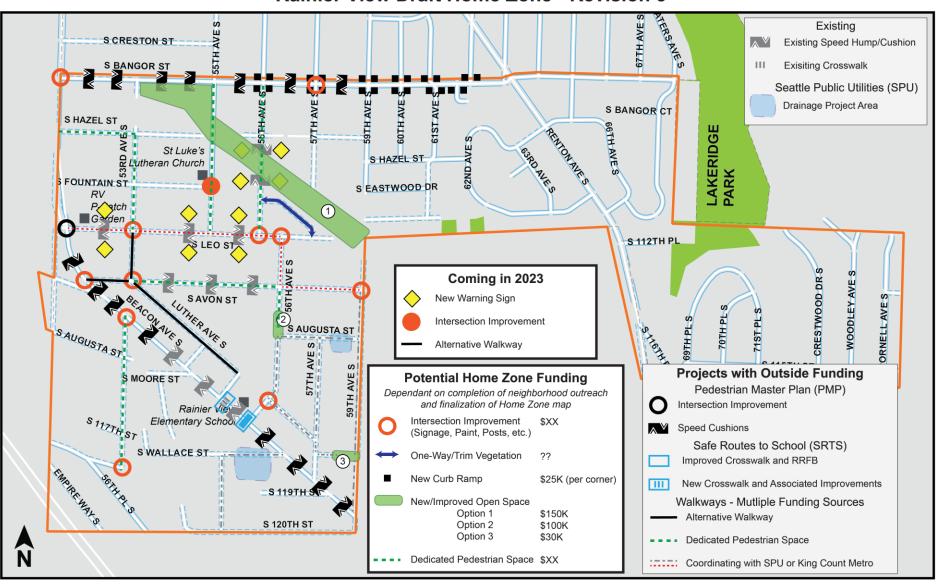
- Additional Home Zone Outreach
- Questions for Steering Committee

Additional Home Zone Outreach

Rainier View Draft Home Zone - Revision 5

Rainier View Elementary:

- Meeting with PTSA Chair and Board Members next week
- Tentative PTSA meeting set for March 11th
- Discuss 1 or 2 PTSA events to get broad community input
- Setting up meeting with principle and staff to discuss home zone



Questions for Steering Committee - 1

Questions for Steering Committee:

 \$1 M from SRTS can go to dedicated pedestrian space

OR

Improvements on Beacon Ave SOR

 Home Zone dollars could fund help fund these improvements



Questions for Steering Committee - 2

Questions for Steering Committee:

 Home Zone dollars could go to open space improvements

OR

Community/School Projects

OR

Other

Rainier View Draft Home Zone - Projects for Outreach/Evaluation (Excludes Walkways)

