RECONNECT WEST SEATTLE



.ixbf h9few will help people safely ride the bus, bike, walk, or take a challenges, prioritizing solutions, and creating a plan that To achieve this vision, we need your help in identifying

of Seattle/Northwest Seaport Alliance. Department of Transportation, Sound Transit, and the Port County Metro, Washington State Ferries, Washington State share the results of this survey and work closely with King transportation partners in Reconnect West Seattle. We will Vust as there are many ways to get around, there are many

Visit the website for more information

물더 꽈눼의하고췻ㅇ시뎐 웹싸이ㅌ로 들어가 芁ᆡ시요. មន្តវ័បឧាគតិព័ប់ម្យាសព័ទំលតរលមីរលព្ខមរួត

Visite el sitio web para más información Booqo barta internetka ee SDOT wixii xog/macluumad dheeraada ah odeeffannoo dabalataatiif weebsaayitii ykn toora intarneetaa ilaalaa

Truy cập vào trang web để biết thêm thông tin

eliteeattle.gov/reconnectwestseattle

TELL US WHAT YOU NEED - TAKE THE SURVEY

from the West Seattle peninsula. know what will help you change the way you travel to and of Transportation (SDOT) and our transportation partners This survey is your chance to let the Seattle Department

eattle.gov/reconnectwestseattle

.fld7.004.405 or 206.4116926399 or 206.400.7511. te eu tostance, please contact us at To request paper surveys, translation, or other

.səgengnel əlditlum The survey will be open until **July 31** and is available in

OUR VISION FOR WEST SEATTLE

.highborhoods like Highland Park and South Park. impact of increased detour traffic in the Duwamish Valley Bridge closure. At the same time, we want to reduce the similar levels seen before the West Seattle High-Rise We have a vision to restore travel across the Duwamish to

www.seattle.gov/transportation/westseattlebridge

GIAO THÔNG GIA TĂNG – Hãy cho chúng tôi biết những gì bạn cần khi di chuyển trong và ngoài khu vực West Seattle

EL TRÁFICO ESTÁ AUMENTANDO – Diganos qué necesita para moverse dentro y fuera de la península del oeste de Seattle

SOCODKA GAADIIDKU WAA UU KORDHAYAA – Bal noo sheeg waxaad u baahan tahay si'aad uga timaadid amase u aadid gacanka/jasiirada galbeed ee Seattle

TRAAFIKIIN GUDDACHAA JIRA – Peeniinsulaa Lixa Siyaatil (West Seattle) dhaquuf ykn deebi'uuf maal akka barbaaddan nutti himaa

앞으로 교통이 더욱 복잡해질 것입니다 – 웨스트시애틀지역의 발전을 위하여 지속적으로 실행하여야할일과 중단해야할일은 무엇인지의견을 주시기를 바랍니다

ចរាចរណ៍ធ្វើដំណើរបានកើនឡើង – សូមប្រាប់យើងពីចំណុចខ្លះដែលអ្នកត្រវកា រដើម្បីធ្វើដំណើរផ្លាស់ទីនៅលើ

交通流量正在上升 – 告訴我們有什麼事你需要駛去及駛離西雅圖西半島

TRAFFIC IS INCREASING - tell us what you need to move on and off the West Seattle peninsula

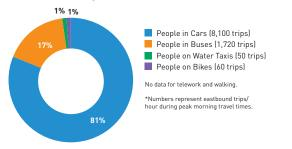
PO Box 34996 Seattle, WA 98124-4996



THE CHALLENGE

The challenge for all of us is that prior to the bridge closure, a good portion of people in West Seattle drove cars on and off the peninsula. Now that the bridge is closed, there are not enough travel lanes to support the same number of cars on the road. We need people to start thinking about other ways to move around. We want to know what you would need to make that change.

How People Got Around in 2019

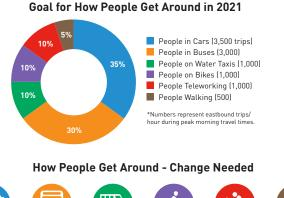


THE SOLUTION

We need every person in West Seattle to, within their means, consider how they can change the way they travel.

Please take our survey and tell us how we can help you take the bus and water taxi, ride bikes, walk, or not take a trip downtown by staying local or working from home more often.

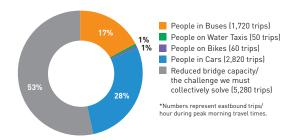
The graph below shows our goal for how we would like to see people get around in 2021 during the rush hour times and the change needed to get there:





*Numbers represent eastbound trips/hour during peak morning travel times

Impacts If No Actions Were Taken



WHAT IS SDOT DOING RIGHT NOW?

We know that not everyone will be able to change the way they travel. Right now, we are doing what we can to help people who continue to drive cars and freight trucks, and ride bikes, by updating the markings on the road, adjusting signal timing, and improving road signs.

We also continue to monitor the condition of the bridge and are currently looking at all options to either repair or replace the bridge. In addition to this ongoing work, we are currently:

- Working with neighborhoods like Highland Park, South Park, Georgetown, and SODO to prioritize projects that will reduce the impact of increased detour traffic through their communities
- Prioritizing transit connections to and from West Seattle
- Building new bicycle projects
- Establishing and improving the detour routes through revised traffic signal timing, signage, and real-time information

WHAT CAN YOU DO NOW?

- Take the Reconnect West Seattle Survey www.seattle.gov/reconnectwestseattle
- Sign-up for West Seattle Bridge updates and emails www.seattle.gov/reconnectwestseattle
- Consider bicycle trips where and when possible
- If driving, please do so outside of the peak commute hours (6-9 am and 4-7 pm)

HOW TO CONTACT US

In the coming weeks, we will offer multiple ways for you to give your input and get your questions answered by SDOT staff. Please sign up for email updates and continue to check the West Seattle Bridge website for information about upcoming town halls and other opportunities to have your voice heard.

If you have any other questions, comments, or suggestions, please feel free to reach out to us. Translated materials are available upon request at westseattlebridge@seattle.gov or 206.400.7511.