Georgetown to South Park Safety Project



Georgetown Carnival

Overview

We're designing a better connection for people biking and walking between the business areas of South Park and Georgetown.

The neighborhoods are adjacent to each other but it's not easy to walk and bike between the two. We're committed to completing these improvements for people walking, biking, and rolling and connect the two neighborhoods.

Background

The need for better connections between Georgetown and South Park was heard throughout community advocacy and past planning including: the Georgetown Mobility Study, Pedestrian Master Plan, Bike Master Plan, Freight Master Plan, Transit Master Plan, and Bicycle and Pedestrian Safety Analysis.

Funding

This project is funded by the 9-year Levy to Move Seattle, approved by voters in 2015. Learn more about the levy at

www.seattle.gov/LevytoMoveSeattle



Schedule

2019: Collected community input

for early design

2021: Completed 30%, 60%, and

100% design

2022: Began environmental

review

2023: Modified 100% design to include interim solution at E Marginal Way S and 16th Ave S

2024: Begin construction

Learn more about the project and subscribe for updates on the project webpage!



If you need this information translated, please call (206) 450-6594.

如果您需要此信息翻譯成中文,請致電 [206] 450-6594.

Kung kailangan mo ang impormasyon na ito na nakasalin sa (206) 450-6594.

Tagalog mangyari lamang na tumawag sa (206) 450-6594.

Si necesita traducir esta información al español, llame al (206) 450-6594.

Odeeffannoon kun akka siif (206) 450-6594.

Nếu quý vị cần thông tin này chuyển ngữ sang tiếng Việt xin gọi (206) 450-6594.

የዚህን መረጃ ትርጉም ከፈለጉ፣ በዚህ ስልክ ቁጥር ይደውሉ፡ (206) 450-6594.

ናይዚ ሓበሬታ ትርጉም እንተደሊኹም፣ በዚ ቁጽሪ ስልኪ ይድውሉ፡ (206) 450-6594.

당신이 번역이 정보를 필요로하는 경우에, [206] 450-6594. 로전화해주십시오.

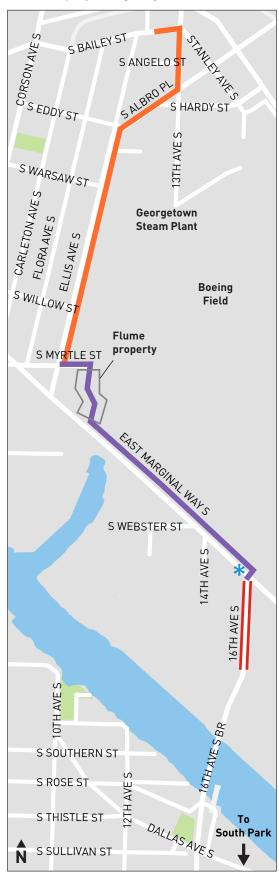
Ching Chan

Public Engagement Lead Phone: (206) 450-6594 Email: GTtoSP@Seattle.gov



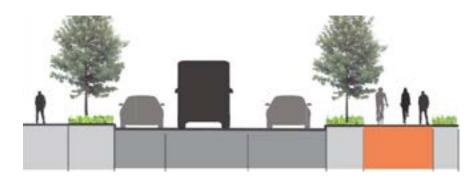
Project Area

The route will connect through the "Flume property" between the Aero Motel and Boeing campus which we're developing in partnership with Seattle Parks and Recreation to create a dog park and walking/biking path. See the Georgetown Flume Off-Leash Area Development webpage for more information: https://www.seattle.gov/parks/about-us/projects/georgetown-flume-off-leash-area-development



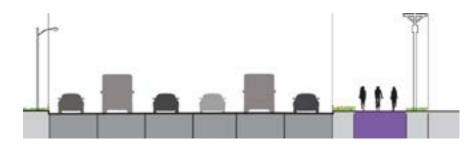
Georgetown Connection

Ellis, Albro, 13th: A walking and biking path on Ellis Ave S, S Albro Pl, and 13th Ave S



E Marginal Way S Connection

North side: A walking/biking path on the north side of E Marginal Way



Interim change: SW side of E Marginal Way S & 16th Ave S

Instead of a concrete curb, the curb will be paint and post. Once the review and permitting process for this area is complete, we will install the concrete curb bulb from our orginal design.

South Park Connection

16th Ave S: One-way protected bike lanes on both sides of 16th Ave S leading to the South Park bridge

