

Magnuson Park Circulation Plan & Comfort Station Feasibility Study Public Meeting #1: 03/30/2021







Magnuson Park Circulation Plan & Comfort Station Feasibility Study Public Meeting #1: 03/30/2021

Agenda:

1. Introductions

Kevin Bergsrud

2. Project Purpose & Goals

Kevin Bergsrud

3. Circulation Plan

Marni Heffron

4. Comfort Station

Dave Rodgers

5. Discussion

All

6. Next Steps

Kevin Bergsrud



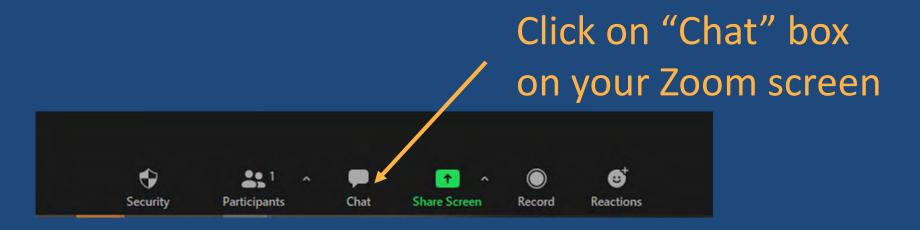
Team Introductions:

- Kevin Bergsrud
- Marni Heffron
- Dave Rodgers
- Amanda Bailey

Seattle Parks and Recreation
Heffron Transportation
MIG

Questions / Discussion about Circulation Plan

- Use "Chat" Feature on Zoom to type of your questions or comments.
- We will review and discuss



Project Purpose:

- Develop a Circulation Plan and identify future improvements for all modes of transportation to, from and through the park and historic district;
- Identify the preferred location and layout for a future Comfort Station;
- Recommend updates to the existing Wayfinding system within the park and historic district.



Timeline:

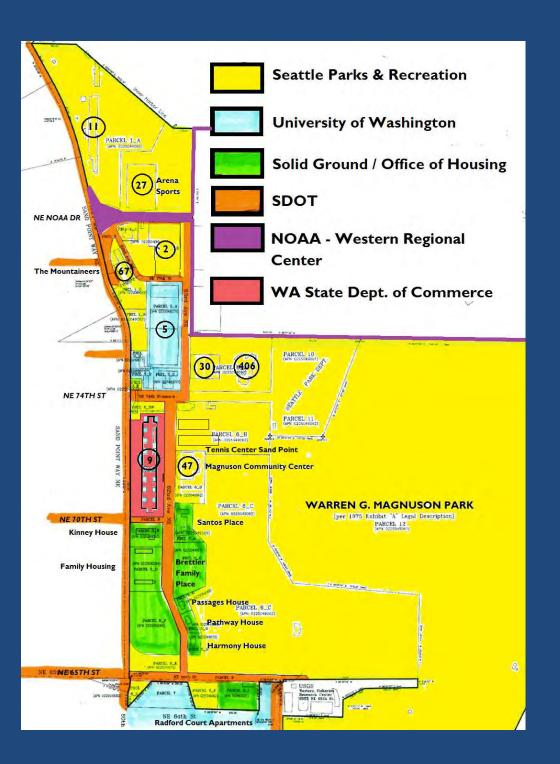
Task	February	March		April	May
Public Meetings			*		*
Evaluate existing conditions / constraints					
2. Develop potential improvement options					
3. Prioritize projects					
4. Preliminary Recommendation and Costs					
5. Final Recommendations					

Circulation Plan Objectives:

- Improve Safety of the transportation system;
- Improve Accessibility for all visitors;
- Make it easier to Navigate through the park and historic district.



Property Ownership:



Circulation Plan Focus Areas:



Circulation Plan – Focus Area #1 NE 74th Street (Main Gate Access)

- Intersection at Sand Point Way is inhospitable to pedestrians;
- No direct or accessible route between Sand Point Way and Dog Park;
- Out-of-date wayfinding signs make it hard to navigate



Circulation Plan – Focus Area #2 North Shore Access

- No accessible route between Sand Point Way and North Shore;
- Pedestrians cross several roadways and uncontrolled intersections;
- Circuitous vehicle route is hard to navigate.



Circulation Plan – Focus Area #3 NE 65th Street

- Highest volume bike and pedestrian route;
- High vehicle speeds;
- Primary access route for trucks (to historic district) and boat trailers.



Circulation Plan – Focus Area #4 70th Street Pedestrian Corridor

- No direct pedestrian route between Sand Point Way and Sportsfield Drive;
- Need better connection to transit on Sand Point Way and 62nd Avenue NE;
- No accessible route to Community Center.



Circulation Plan – Focus Area #5 Sportsfield Drive NE

- No pedestrian facility along much of Sportsfield Drive NE;
- Overgrown off-street trails at south end of corridor have limited visibility and width;
- High vehicle speeds;
- No accessible route.



Circulation Plan – Focus Area #6 Create Barrier-Free Recreation Loop




Circulation Plan – Other Needs

- #7 63rd Avenue NE No accessible route between NE 74th Street and Building 2;
- #8 Lakeshore Drive NE Connections between parking areas and the promenade (old navy service road near the shore).
- #9 Connections to North Shore More direct connection from North Shore to 63rd Avenue NE.

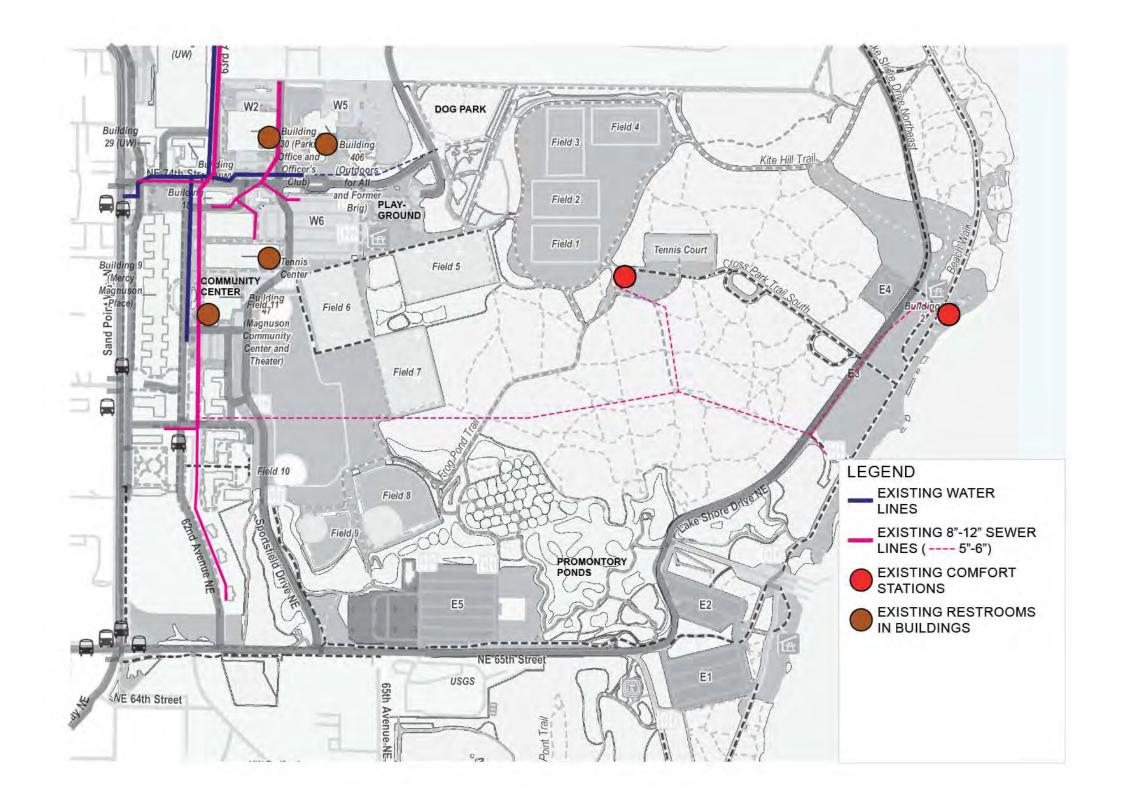
Questions / Discussion about Circulation Plan

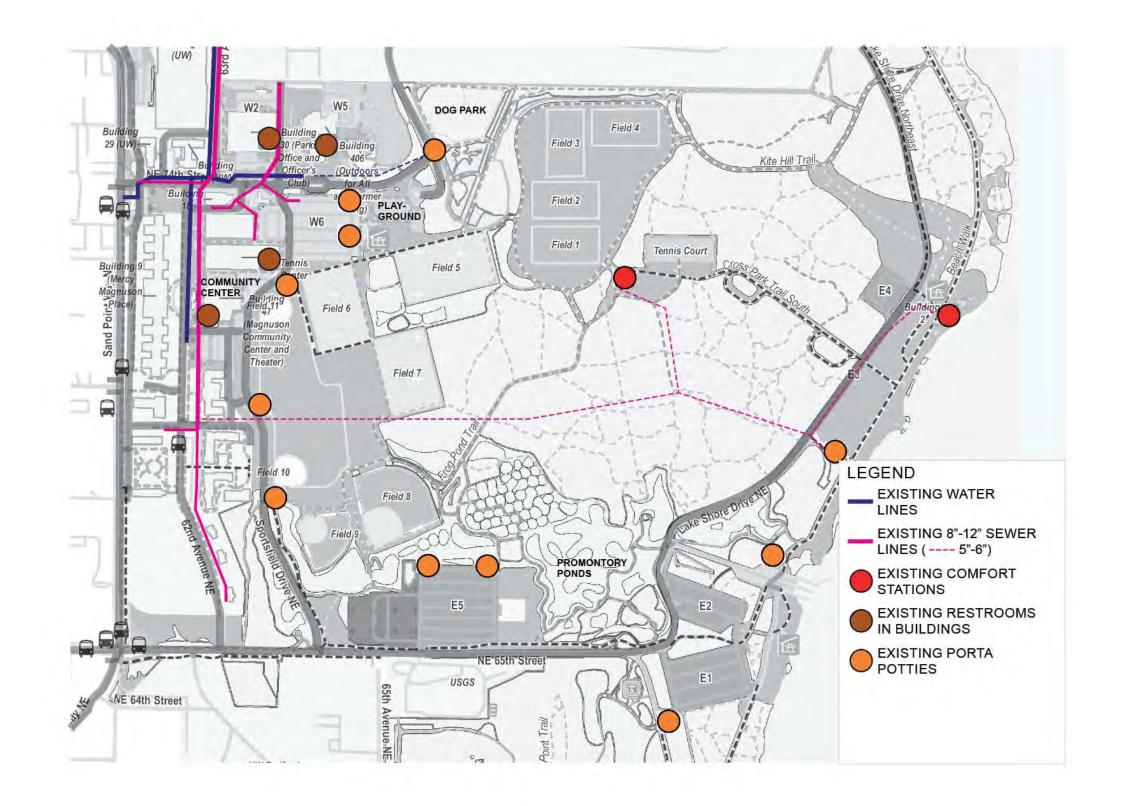
- Use "Chat" Feature on Zoom to type of your questions or comments.
- We will review and discuss

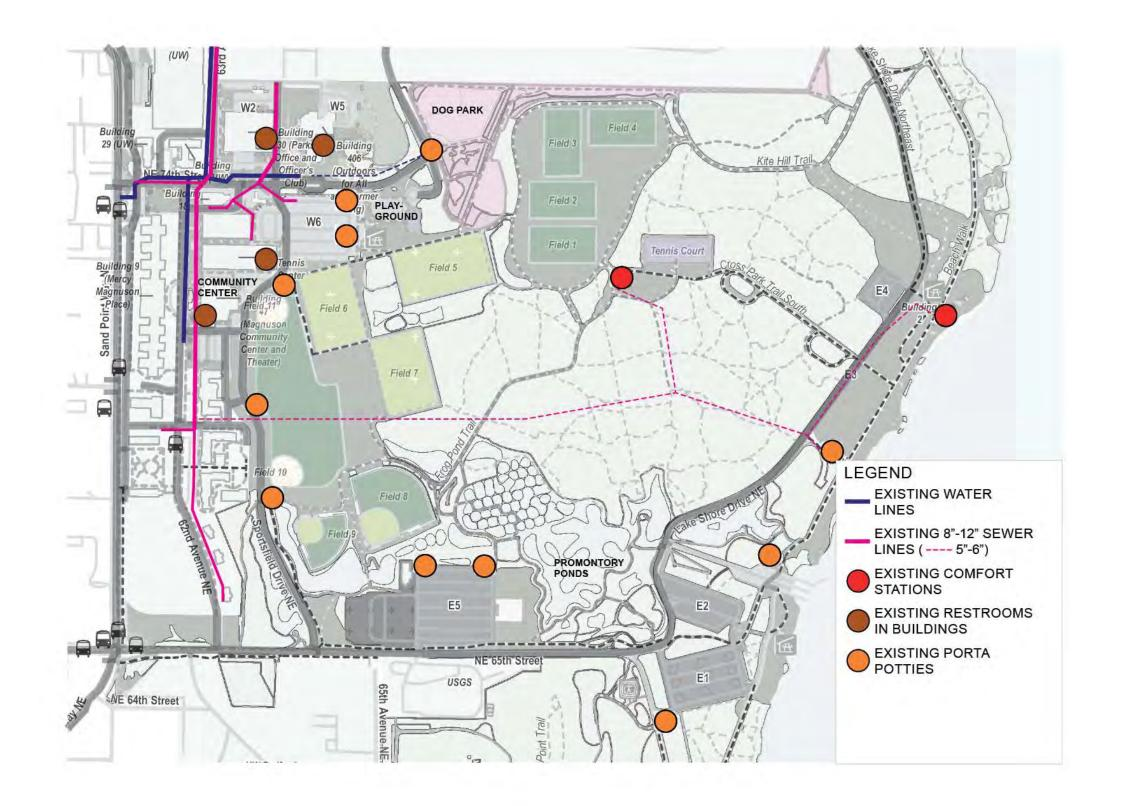


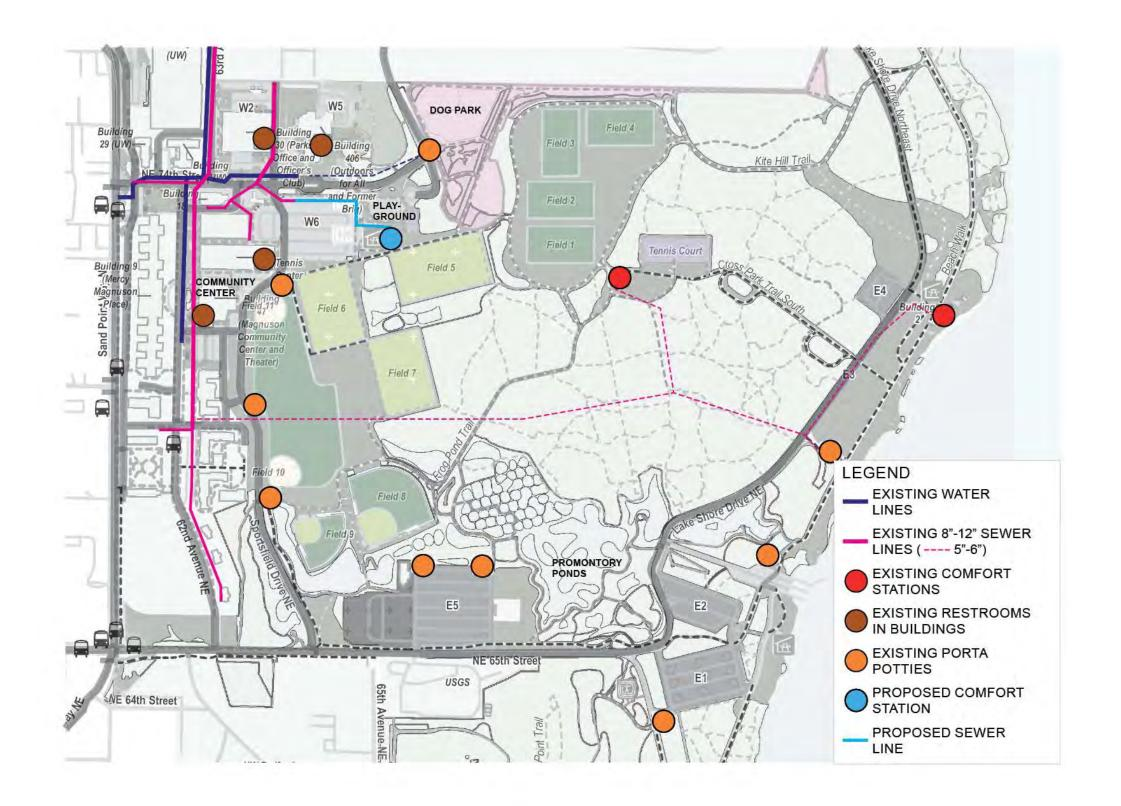
Comfort Station Feasibility Study Objective:

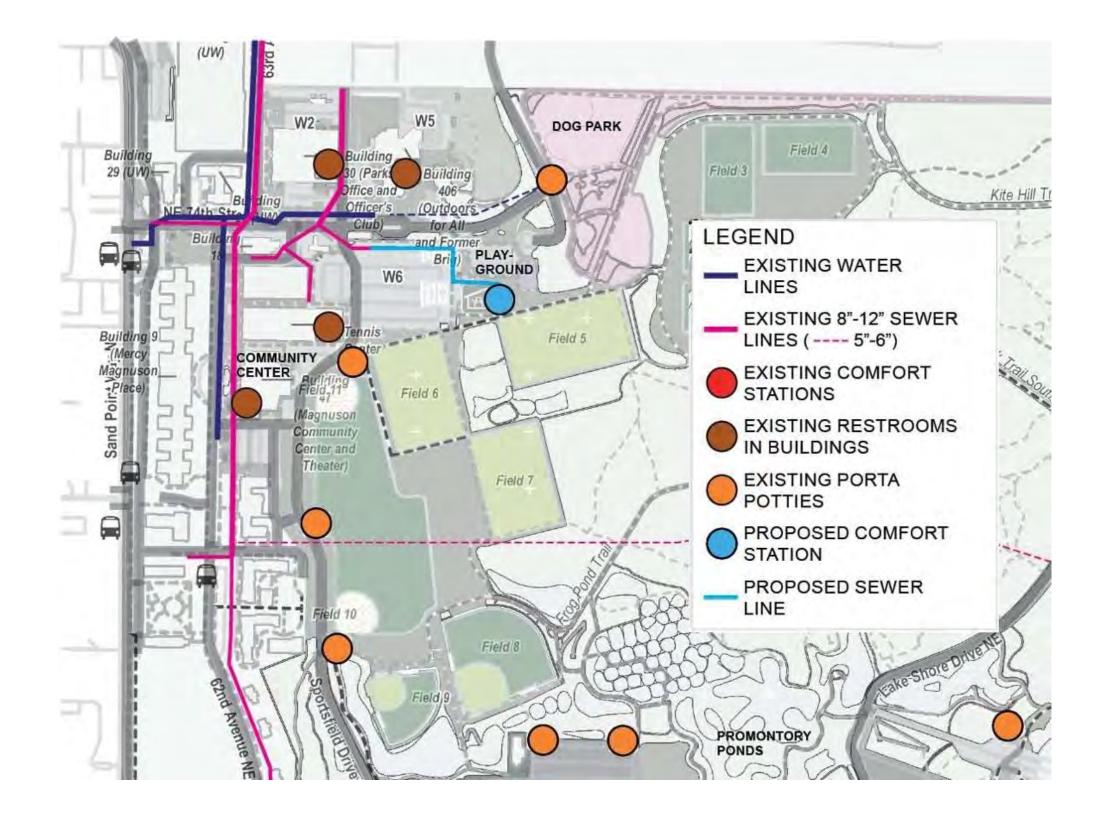
- Identify preferred location for a new Comfort Station
 - High need location
 - Proximity to existing utilities
- Estimate cost





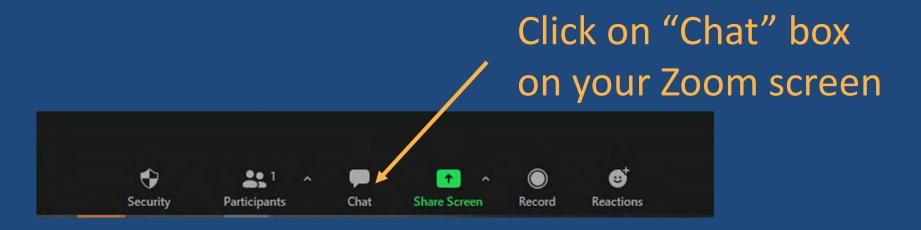






Questions / Discussion about Comfort Station Siting

- Use "Chat" Feature on Zoom to type of your questions or comments.
- We will review and discuss



Provide Feedback through On-Line Survey:

- Survey Link can be found at: http://www.seattle.gov/parks/about-us/currentprojects/magnuson-park-circulation
- OR just Google "Magnuson Park Circulation"
- Input about how you travel to park, and issues you would like to see addressed
- Survey open until April 13, 2021

Next Steps:

- Use survey input to refine issues that should be addressed;
- Develop improvement concepts;
- Prepare preliminary recommendation and priority list;
- Meet with Public in May to vet that list;
- Finalize the recommendations.